

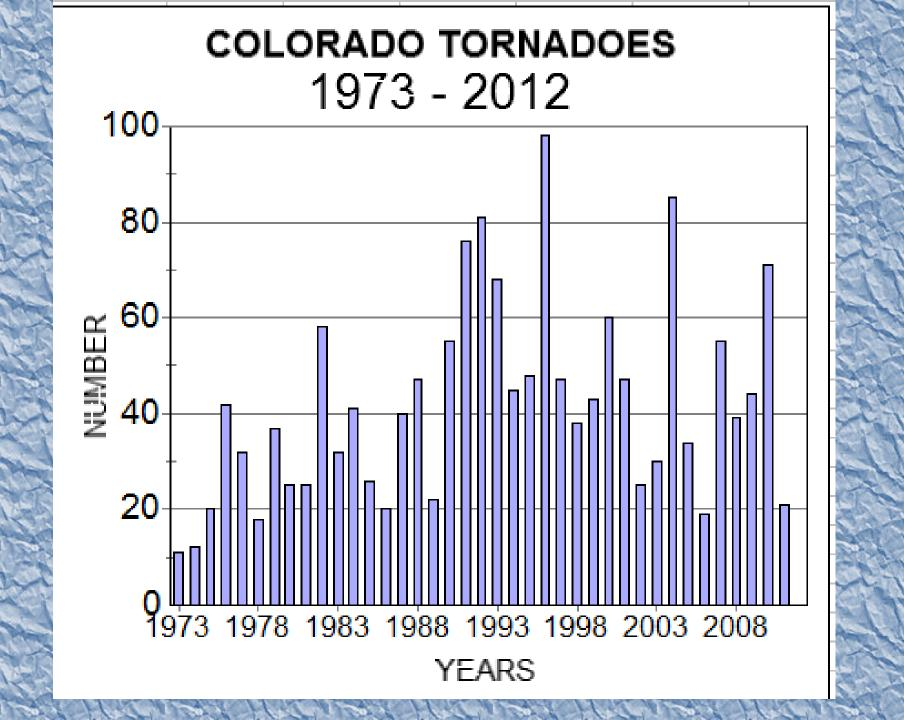
# NWS Tornado Operations DIA Control Tower Discussion August 21, 2014





Photography by Chris Kirby
° 2012 ALL RIGHTS RESERVED

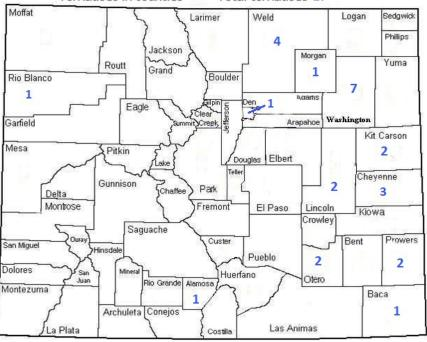
Mt Evans Tornado 7/28/12 Courtesy Tyler Demi-Breuer



## Tornadoes in Colorado

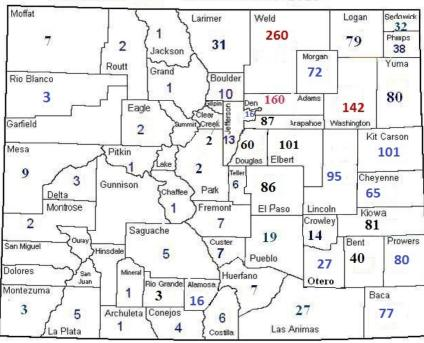
#### TORNADOES REPORTED IN COLORADO COUNTIES IN 2013

Tornadoes in counties 27 Total tornadoes 27

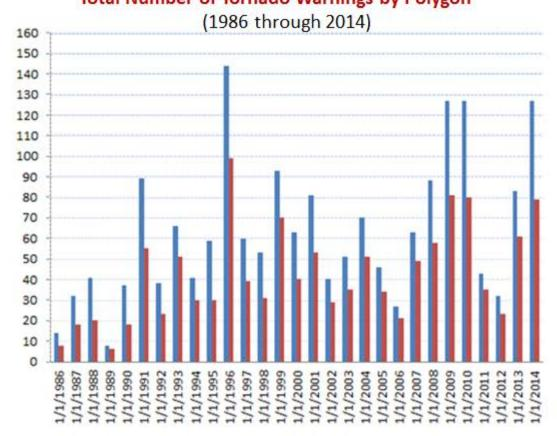


#### TORNADOES REPORTED IN COLORADO COUNTIES 1950-2013

Total tornadoes: 1974 Number in counties: 2010



## Total Number of Tornado Warnings for all Counties Total Number of Tornado Warnings by Polygon





### Impact Based Warning Experimental Product



## On April 1, 2013 – Expands to include all offices in NWS Central Region





## **Impact Based Warning Experimental Product**



| 1          |         | Part Law F    | NGFIELD HAS ISSUED A |
|------------|---------|---------------|----------------------|
| P. Sandard | 200 100 | TOTCE IN SPRI | NGI ==               |

THE NATIONAL WEATHER SERVICE IN SPRI TORNADO WARNING FOR...

NORTHWESTERN NEWTON COUNTY IN SOUTHWEST MISSOURI... NOKTHWESTERN NEWTON COUNTY IN SOUTHEAST KANSAS... SOUTHWESTERN JASPER COUNTY IN SOUTHWEST MISSOURI...

THIS INCLUDES THE CITY OF JOPLIN...

AT 514 PM CDT...A TORNADO EMERGENCY FOR THE CITY OF JOPLIN A CONFIRMED LARGE AND DESTRUCTIVE TORNADO WAS LOCATED NEAL UNTIL 600 PM CDT. BAXTER SPRINGS MOVING NORTHEAST AT 40 MPH.

THIS IS A PARTICULARLY DANGEROUS SITUATION.

HAZARD...DEADLY TORNADO AND BASEBALL SIZE HAIL SOURCE... SPOTTERS AND LAW ENFORCEMENT CONFIRMED TORNADO. SIGNIFICANT DAMAGE TO HOMES REPORTED IN THE OAK

IMPACT...LIFE THREATENING SITUATION. EXTENSIVE DAMAGE AND BUILDINGS... UPROOTED TREES AND DEBRIS WILL RESTRICT ACCESS INTO MANY AREAS.

OTHER LOCATIONS IN THE WARNING...JOPLING. IF YOU ARE IN OR NEAR JOPLIN TAKE COVER IMMEDIATELY!

LAT...LON 3716 9479 3707 9426 3697 9438 3701 9479 TIME...MOT...LOC 2216Z 2478EG 36KT 3708 9470

TORNADO DAMAGE THREAT...CATASTROPHIC TORNADO...OBSERVED

HAIL...2.75IN

#### **Tornado Tag**

**TORNADO...RADAR INDICATED** Evidence on radar and near storm environment is supportive of a tornado. A tornado may be developing or ongoing, but no confirmation has been received.

TORNADO...OBSERVED

Tornado is confirmed by spotters, law enforcement, etc.

#### **Tornado Damage Threat Tag**

TORNADO DAMAGE THREAT...CONSIDERABLE

There is credible evidence that a tornado, capable of producing considerable damage, is imminent or ongoing.

**TORNADO DAMAGE** THREAT...CATASTROPHIC

A severe threat to human life and catastrophic damage from a tornado is occurring. This will only be used when reliable sources confirm a violent tornado.

#### **Tornado Tag In Severe Thunderstorm Warnings**

TORNADO...POSSIBLE

A severe thunderstorm has some potential for producing a tornado although forecaster confidence is not



## These are both tornadoes

#### Supercell

Stormscale rotation
Mesocyclone
Tornado forms in
mature thunderstorm.
On radar, look for large
rotating storm.

Good warning verification

Can be violent or weak

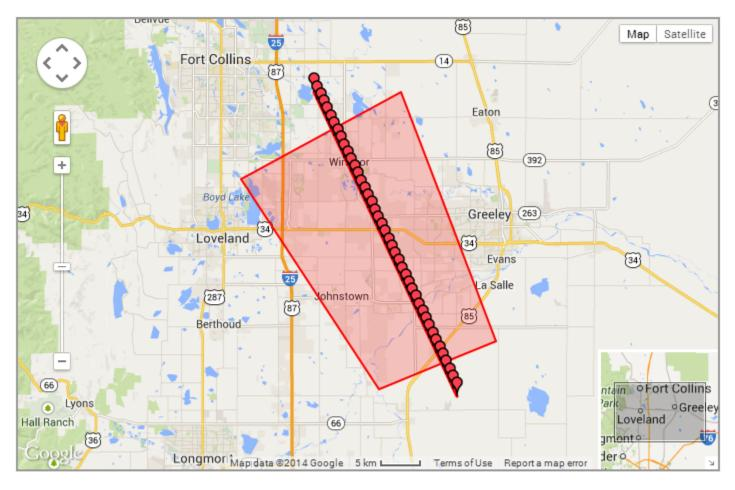
## Non supercell

no storm rotation
no mesocyclone
tornado forms in early
stage of development.
On radar, look for a
boundary.
poor warning
verification

@ Mitch farrell

tend to be weak

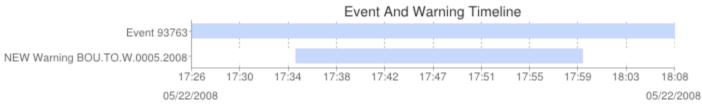
#### Warning Polygon And Event Mapping



#### Legend:

White Marker - Unwarned Eve Red Marker - Warned Event S Red/White Marker - Warned A Red Polygon - Warned Area

Click on any marker or poly



000

WFUS55 KBOU 221735 TORBOU COC069-123-221800-/O.NEW.KBOU.TO.W.0005.080522T1735Z-080522T1800Z/

BULLETIN - EAS ACTIVATION REQUESTED TORNADO WARNING NATIONAL WEATHER SERVICE DENVER CO 1135 AM MDT THU MAY 22 2008


THE NATIONAL WEATHER SERVICE IN DENVER HAS ISSUED A

- \* TORNADO WARNING FOR... SOUTHEASTERN LARIMER COUNTY IN NORTH CENTRAL COLORADO WEST CENTRAL WELD COUNTY IN NORTHEAST COLORADO
- \* UNTIL NOON MDT
- \* AT 1135 AM MDT...NATIONAL WEATHER SERVICE DOPPLER RADAR WAS TRACKING A LARGE AND EXTREMELY DANGEROUS TORNADO NEAR GILCREST...OR 10 MILES SOUTHWEST OF GREELEY. THIS STORM WAS MOVING NORTHWEST AT 29 MPH.
- \* LOCATIONS IN THE WARNING INCLUDE BUT ARE NOT LIMITED TO WINDSOR...
  SEVERANCE...MILLIKEN...JOHNSTOWN...GILCREST AND WESTERN GREELEY.

THE SAFEST PLACE TO BE DURING A TORNADO IS IN A BASEMENT. GET UNDER A WORKBENCH OR OTHER PIECE OF STURDY FURNITURE. IF NO BASEMENT IS AVAILABLE...SEEK SHELTER ON THE LOWEST FLOOR OF THE BUILDING IN AN INTERIOR HALLWAY OR ROOM SUCH AS A CLOSET. USE BLANKETS OR PILLOWS TO COVER YOUR BODY AND ALWAYS STAY AWAY FROM WINDOWS.

IF IN MOBILE HOMES OR VEHICLES...EVACUATE THEM AND GET INSIDE A SUBSTANTIAL SHELTER. IF NO SAFE SHELTER IS AVAILABLE...LIE FLAT IN THE NEAREST DITCH OR OTHER LOW SPOT AND COVER YOUR HEAD WITH YOUR HANDS.

LAT...LON 4046 10505 4055 10483 4029 10470 4024 10486 TIME...MOT...LOC 1735Z 149DEG 25KT 4030 10483



## Less common, harder to detect

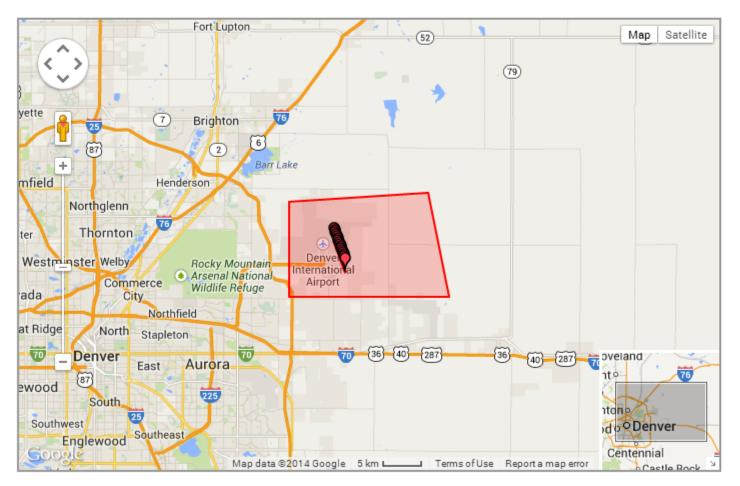


The Wedge Tornado 5/22/09, Weld County Courtesy State Farm

Verification > Evaluation > Storm Data > Training > Data Tools > Resources > About > Report a

Home >> Verification >> Severe >> Request

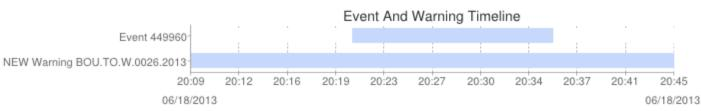
#### Warning Polygon And Event Mapping



#### Legend:

White Marker - Unwarned E Red Marker - Warned Event Red/White Marker - Warned Red Polygon - Warned Area

Click on any marker or po



WFUS55 KBOU 182009 TORBOU

236

COC001-031-182045-/O.NEW.KBOU.TO.W.0026.130618T2009Z-130618T2045Z/

BULLETIN - EAS ACTIVATION REQUESTED TORNADO WARNING NATIONAL WEATHER SERVICE DENVER CO 209 PM MDT TUE JUN 18 2013

THE NATIONAL WEATHER SERVICE IN DENVER HAS ISSUED A

- \* TORNADO WARNING FOR . . . NORTHEASTERN DENVER COUNTY IN NORTHEAST COLORADO... WESTERN ADAMS COUNTY IN NORTHEAST COLORADO...
- \* UNTIL 245 PM MDT

HAZARD...TORNADO.

\* AT 209 PM MDT...A SEVERE THUNDERSTORM CAPABLE OF PRODUCING A TORNADO WAS LOCATED NEAR D.I.A. TERMINAL AND CONCOURSES...OR 16 MILES EAST OF DENVER...MOVING NORTHEAST AT 5 MPH.

SOURCE...RADAR INDICATED ROTATION.

IMPACT...SPORADIC DAMAGE TO MOBILE HOMES...ROOFS AND VEHICLES.

\* LOCATIONS IMPACTED INCLUDE...

NORTHEASTERN AURORA...DENVER INTERNATIONAL AIRPORT AND D.I.A. TERMINAL AND CONCOURSES.

PRECAUTIONARY/PREPAREDNESS ACTIONS...

TAKE COVER NOW! MOVE TO A BASEMENT OR AN INTERIOR ROOM ON THE LOWEST FLOOR OF A STURDY BUILDING. AVOID WINDOWS. IF IN A MOBILE HOME...A VEHICLE OR OUTDOORS...MOVE TO THE CLOSEST SUBSTANTIAL SHELTER AND

## DIA Tornado-June 18, 2013 Non-Supercell Tornado



## Hazardous Weather Outlook (HWO)

THIS HAZARDOUS WEATHER OUTLOOK IS FOR NORTHEAST AND NORTH CENTRAL COLORADO.

.DAY ONE . . . TODAY AND TONIGHT

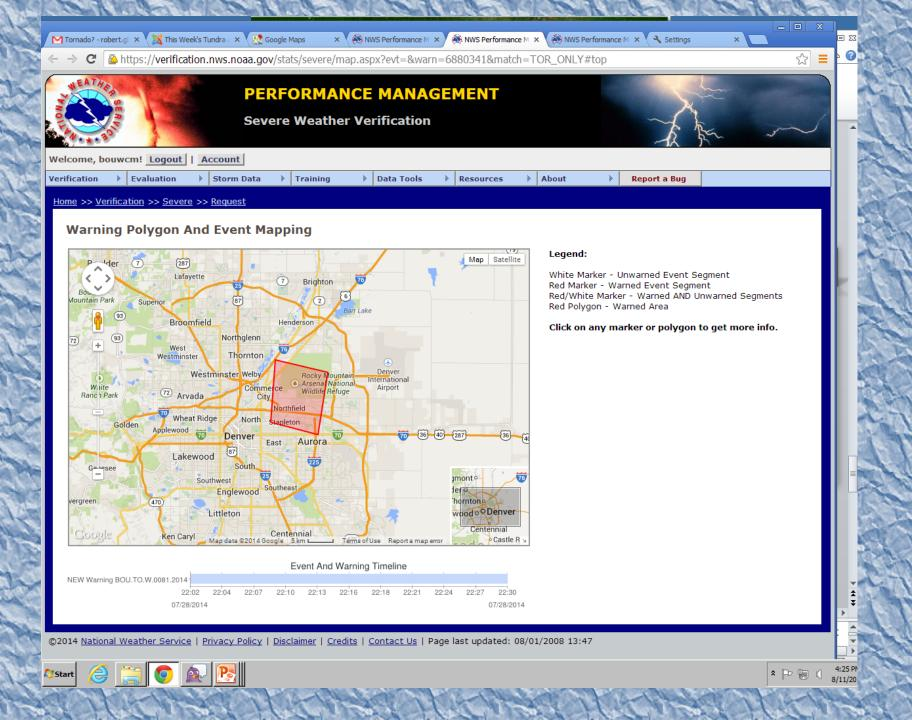
SCATTERED THUNDERSTORMS WILL DEVELOP AGAIN THIS AFTERNOON AND CONTINUE INTO THE EVENING HOURS. THE BEST MOISTURE AND INSTABILITY WILL BE EAST OF A LINE FROM NEAR GREELEY TO DIA WHERE SEVERE STORMS WILL BE POSSIBLE WITH GOLF BALL SIZE HAIL AND DAMAGING WINDS THE PRIMARY THREAT WITH A TORNADO ALSO POSSIBLE WITH STORMS THAT COULD BECOME MORE ORGANIZED AS THEY MOVE EAST. FARTHER WEST...BRIEF HEAVY RAIN...SMALL HAIL AND WIND GUSTS TO 50 MPH WILL BE POSSIBLE FROM THE THUNDERSTORMS. IN ADDITION...A WEAK DENVER CYCLONE HAS ALREADY FORMED AND THIS SHOULD STRENGTHEN INTO THE EARLY AFTERNOON WITH THE STRONGEST CONVERGENCE RUNNING SOUTH TO NORTH NEAR DIA. ALONG THIS BOUNDARY STORMS COULD BECOME LOCALLY MORE INTENSE WITH A NON SUPERCELL TORNADO POSSIBLE. STORMS WILL DEVELOP IN THE FOOTHILLS BY LATE MORNING AND THEN ON THE PLAINS DURING THE AFTERNOON.

.DAYS TWO THROUGH SEVEN...WEDNESDAY THROUGH MONDAY

DRY CONDITIONS WILL PREVAIL ACROSS THE OUTLOOK AREA THROUGH THE PERIOD WITH TEMPERATURES ABOVE SEASONAL NORMALS. THE DRY AND WARM CONDITIONS WILL HELP INCREASE THE FIRE DANGER.

.SPOTTER INFORMATION STATEMENT...

SPOTTER ACTIVATION MAY BE NEEDED OVER THE NORTHEAST PLAINS AFTER 2 PM.



655 WFUS55 KBOU 282202 TORBOU COC001-031-282230-/O.NEW.KBOU.TO.W.0081.140728T2202Z-140728T2230Z/

BULLETIN - EAS ACTIVATION REQUESTED TORNADO WARNING NATIONAL WEATHER SERVICE DENVER CO 402 PM MDT MON JUL 28 2014

THE NATIONAL WEATHER SERVICE IN DENVER HAS ISSUED A

- \* TORNADO WARNING FOR... CENTRAL DENVER COUNTY IN NORTHEAST COLORADO... SOUTHWESTERN ADAMS COUNTY IN NORTHEAST COLORADO...
- \* UNTIL 430 PM MDT
- \* AT 402 PM MDT...A SEVERE THUNDERSTORM CAPABLE OF PRODUCING A TORNADO WAS LOCATED OVER NORTHEASTERN DENVER...MOVING NORTH AT 5 MPH.

HAZARD...TORNADO.

SOURCE...RADAR INDICATED ROTATION.

IMPACT...FLYING DEBRIS WILL BE DANGEROUS TO THOSE CAUGHT WITHOUT SHELTER. MOBILE HOMES WILL BE DAMAGED OR DESTROYED. DAMAGE TO ROOFS...WINDOWS AND VEHICLES WILL OCCUR. TREE DAMAGE IS LIKELY.

\* LOCATIONS IMPACTED INCLUDE... NORTHERN DENVER...WESTERN AURORA AND SOUTHERN COMMERCE CITY.

TAKE COVER NOW! MOVE TO A BASEMENT OR AN INTERIOR ROOM ON THE LOWEST FLOOR OF A STURDY BUILDING. AVOID WINDOWS. IF YOU ARE IN A MOBILE HOME...A VEHICLE OR OUTDOORS...MOVE TO THE CLOSEST SUBSTANTIAL

Alerts Home

Account Settings

#### **iNWS Alert Areas**

Add New Alert Area

80015

**Boulder County** 

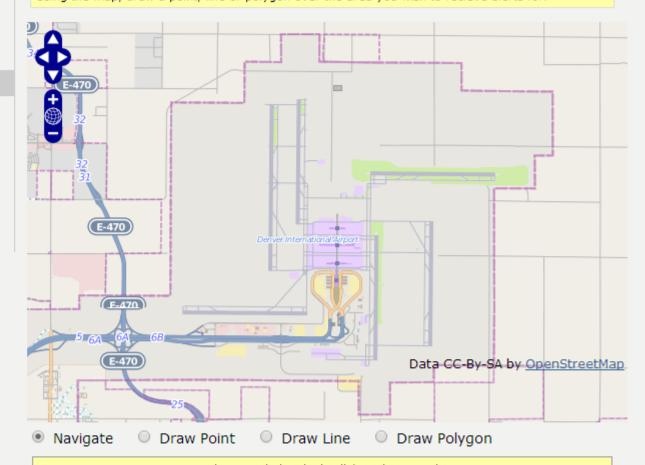
Arapahoe County

#### **Hydrology Alert Points**

Add New Hydro Point

#### Create an alert point or alert area by custom drawing.

Using the map, draw a point, line or polygon over the area you wish to recieve alerts for.

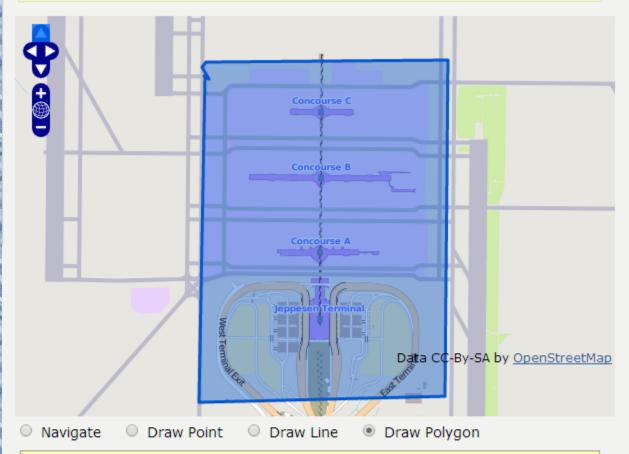


For 'Draw Point' - Single click to draw a point.
For 'Draw Line' and 'Draw Polygon' - Single click to add points, double click to end drawing.

Note: For polygons, do not end your drawing by double clicking near your first point, the application will automatically close the polygon.

#### Create an alert point or alert area by custom drawing.

Using the map, draw a point, line or polygon over the area you wish to recieve alerts for.



For 'Draw Point' - Single click to draw a point.
For 'Draw Line' and 'Draw Polygon' - Single click to add points, double click to end drawing.
Note: For polygons, do not end your drawing by double clicking near your first point,
the application will automatically close the polygon.

Next

Back

## Join our spotter team!

