

## THOUGHTS ON ICING from a pilot's perspective

**Presented by John Hazlet** 



Some presenters like to introduce themselves by impressing their victims with a long boring spiel listing their qualifications and experience.



#### INTENTIONALLY LEFT BLANK



Pilot for 49 years 23,000 hours flying big and small airplanes Airline
Transport Pilot Flight Engineer Flight Instructor Ground Instructor Aircraft
Dispatcher ATP-CFI-Multiengine-Commercial-Instrument-Private Examiner
for 35+years no accidents or violations Captain Part 121 & 135 ops
Training Captain Check Captain maintenance test pilot Director of
Operations for four companies VP Flight VP Maintenance VP Safety &
Standards founding VP Regional Air Cargo Carriers Association member
of several FAA Aviation Rulemaking Committees member of TSA Aviation
Security Advisory Committee Chief Instructor at Pasadena City College
FAA-approved/college credit aviation degree program for 24 years several

### LIKES TO FLY

For more details (if you're really interested) ask at the coffee break


































## ... plus a huge power to weight ratio that allows climb out of the ice at 2500+ FPM ...



... plus thousands of hours of cockpit experience – with the gumption to refuse clearances that won't work in icing weather....







### Another Big Problem:

## PILOT TRAINING specific to flight/ground icing

We won't solve it today....



#### CHALLENGE

- How to provide adequate inflight icing data to everyone within this spectrum
  - For preflight planning
  - For inflight updates
- Assistance for GA pilots in trouble



### CONCENTRATE ON NOAA JAVA TOOLS

- Personal fetish
  - –Very useful
  - –Very flexible
- Under-used
- Misunderstood



### ADDS JAVA TOOLS Flight Path Java Tool Application

- Extremely useful product but....
  - Needs more direct access to icing charts
  - Quicker launch
  - Possible inflight access via ADS-B In?

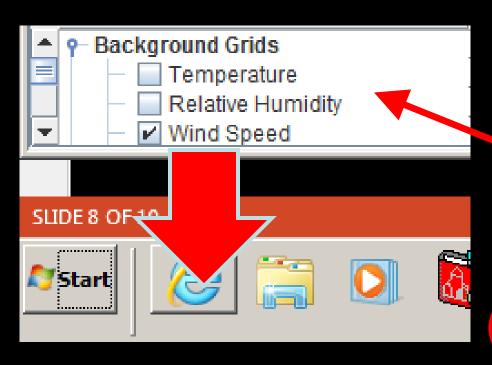
### ADDS JAVA TOOLS Flight Path Java Tool Application

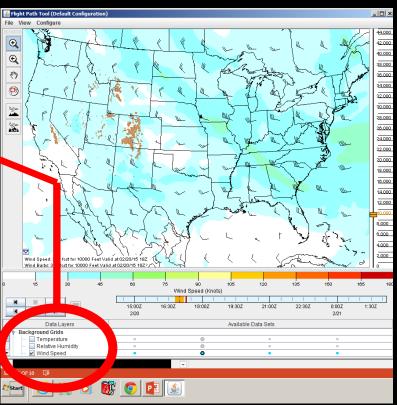
- Better explanation (tutorial?) on how to use icing charts
  - Altitude slider
  - Time slider
  - Zoom in on specific area



### **JAVA ICING CHARTS**

 Icing chart option is masked from view when program opens

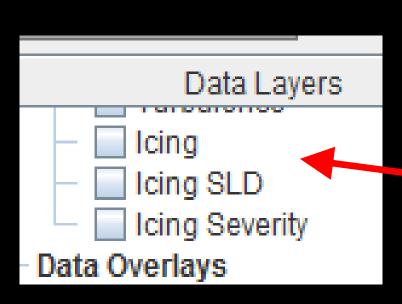


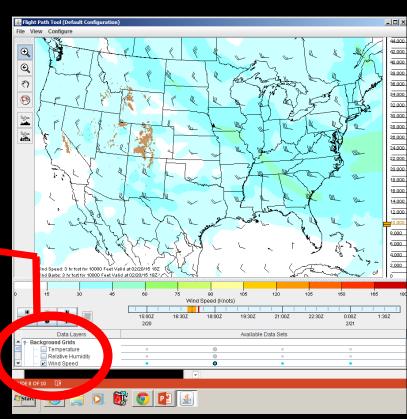




### JAVA ICING CHARTS

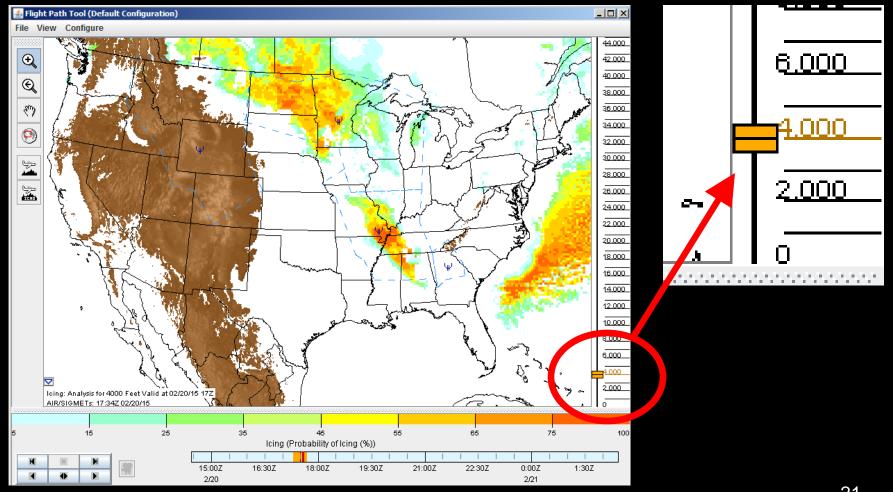
 Icing chart option is masked from view when program opens





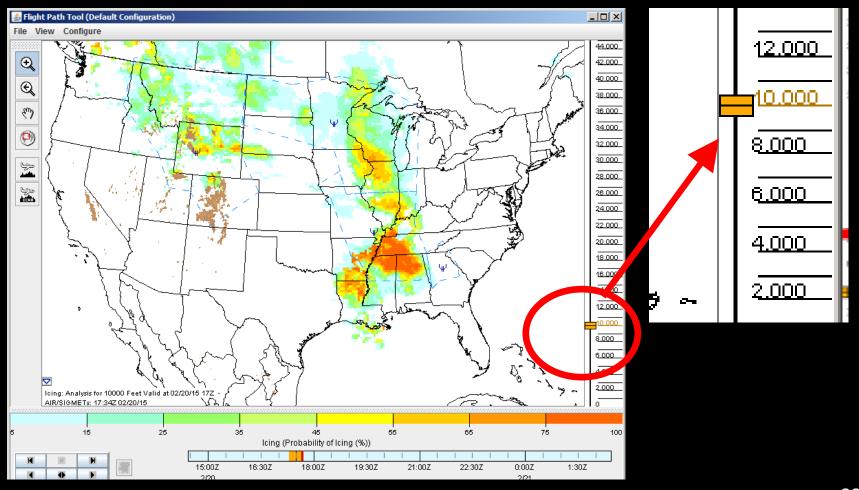


## JAVA ICING CHARTS Altitude Slider



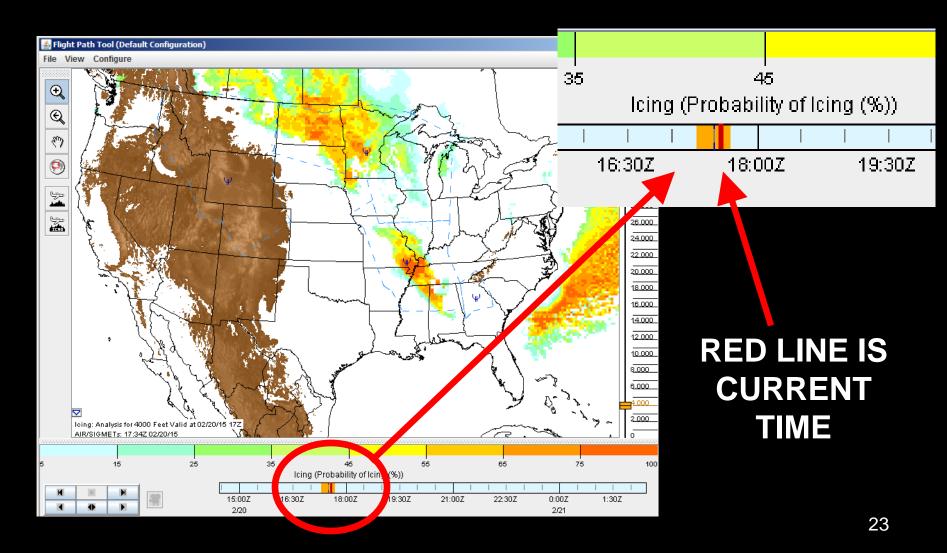


## JAVA ICING CHARTS Altitude Slider



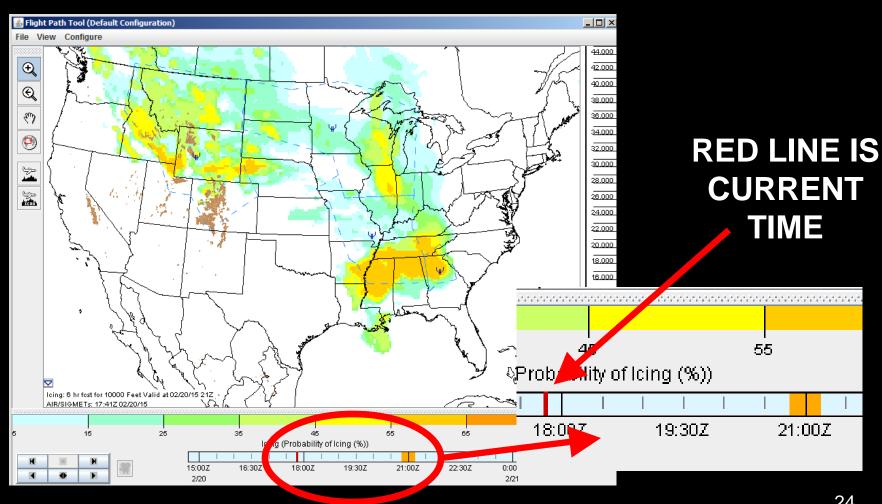


## JAVA ICING CHARTS Time Slider



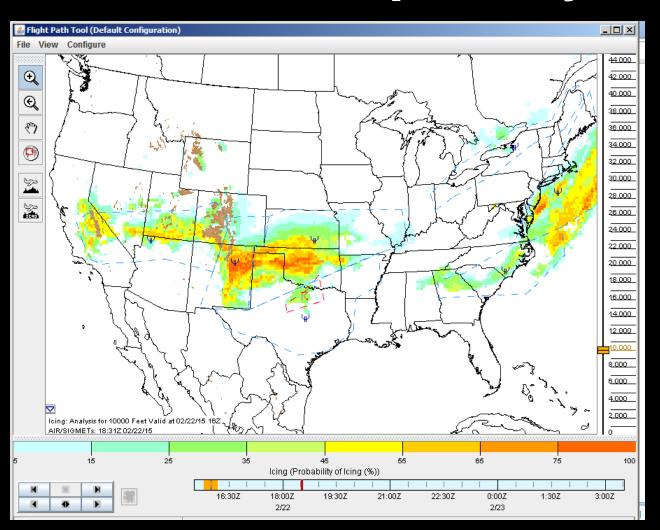


### JAVA ICING CHARTS Time Slider



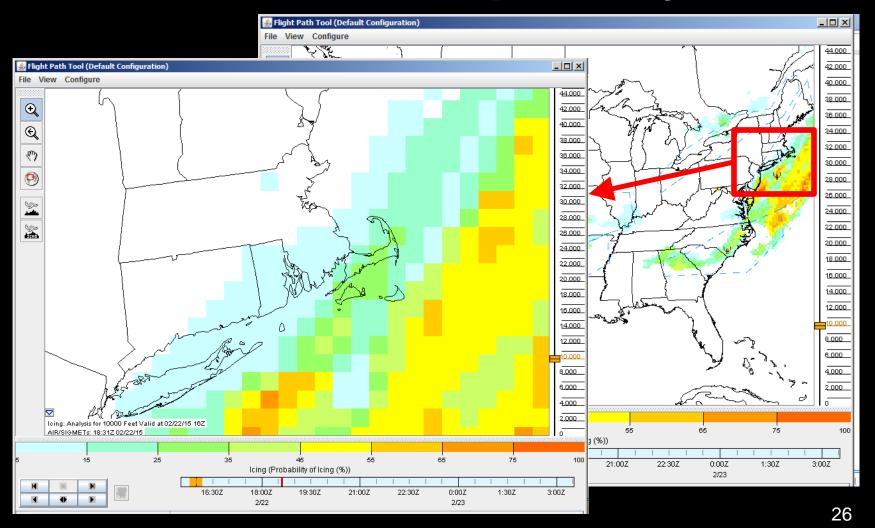


## JAVA ICING CHARTS Zoom-in Capability





## JAVA ICING CHARTS Zoom-in Capability





## REAL TIME INFLIGHT REPORTS OF ICING CONDITIONS

- Via ADS-B IN, XM Satellite, etc.?
  - -Display of Center Wx Reports
  - -Icing info via XM Satellite?
  - -Java Flight Plan charts?
- Icing PIREPS available to ARTCC?



#### **HOW ABOUT GROUND ICING?**

- Outside the purview of this meeting?
  - —Ground deicing
  - Ground anti-icing
  - Light plane pilots
    - Heated hangar fallacy
    - Holdover times
- Wanna talk about it?



### HOW TO HELP THE LIGHTPLANE PILOT WHO HAS PICKED UP AN ELABORATE **DECORATION OF ICE** ... and is whining to ATC for help

## QUESTIONS? COMMENTS? DISCUSSION?

