

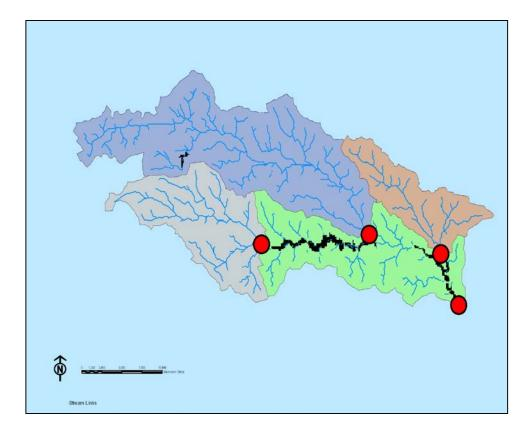
D. Gochis, W. Yu, A. Dugger, J. McCreight, K. Sampson, D. Yates, A. RafieeiNasab, L. Karsten, L. Read, K. Fitzgerald, Y. Zhang, R. Cabell

National Center for Atmospheric Research

#### Conceptualization of Land Surface vs. Traditional Hydrologic Models

## Description of traditional hydrological models:

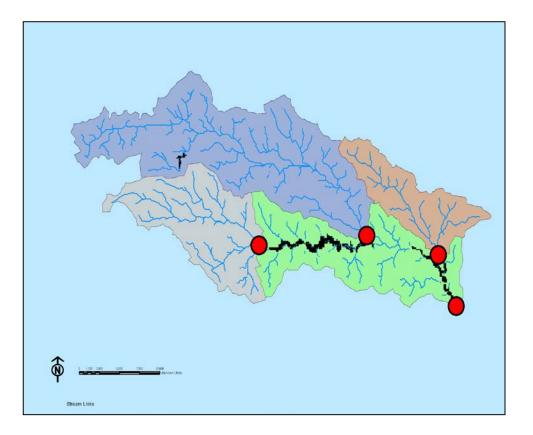
- Discrete spatial elements:
  - Catchments
  - Hillslopes
  - Response Units ('X'RUs)
  - Aquifers
  - Reservoirs
  - River networks
  - Often as 'objects'



#### Description of traditional hydrological models:

- Traditional/engineering hydrologists often viewed the world as catchments of 'black boxes':
- Rational method:
  - $Q_{Peak} = CAR$ ca. 1851
    - C = coefficient/scaling parameter A = catchment area R = avg precip intensity
- Curve Numbers:

$$Q = \frac{(P - \lambda S_{max})}{P + (1 - \lambda)S_{max}}$$



Q = total runoff volume

P = volume of precipitation

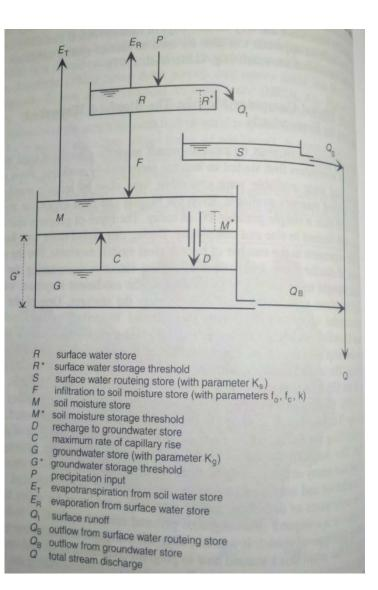
Smax = empirical maximum storage volume ~  $\left(\frac{100}{CN} - 1\right)$ 

CN – Curve number, empirical for land cover/land use, adjusted for antecedent moisture conditions

 $\lambda$  = empirical coefficient

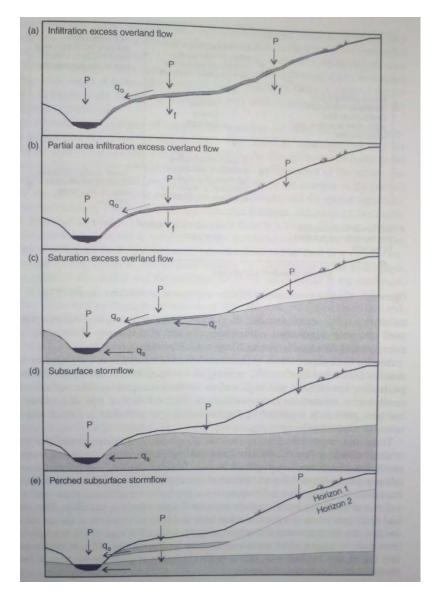
# Description of traditional hydrological models:

- Traditional/engineering hydrologists often viewed the world as catchments of 'black boxes':
- 'Stanford Model (soil moisture accounting):
  - Series of storages (buckets)
  - Movement between buckets
  - Discharge/ET from buckets



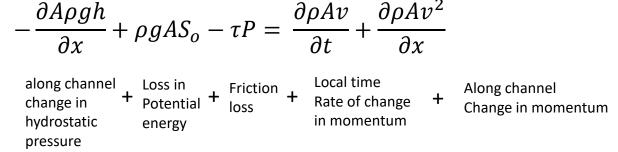
# Description of hydrological models:

- Modern hydrologists attempt to 'move water' around based on spatial gradients and coupled energy and water fluxes...
  - 'Hillslope hydrology'
  - River channel hydraulics
  - Ecosystem/atmo interactions
  - Biogeochemistry

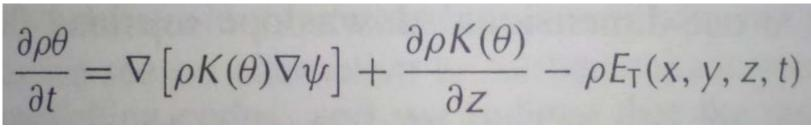


## Description of hydrological models:

• Fundamental surface flow equations expressed in terms of the St. Venant Equations:  $\frac{\partial A u}{\partial A u} = \frac{\partial A u}{\partial A u^2}$ 



 Fundamental sub-surface flow equations expressed in terms of Darcy-Richard's Equations:



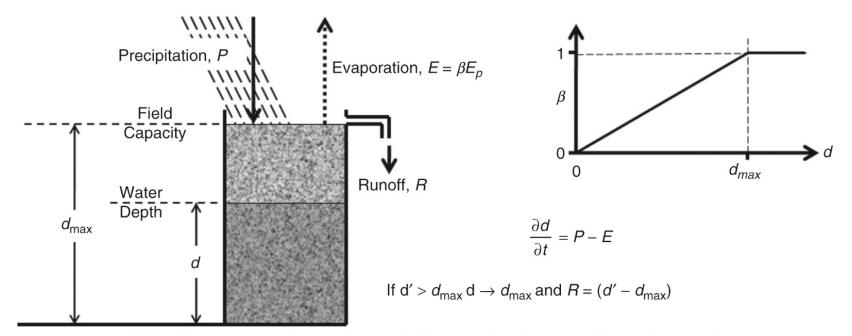
Time rate of Change of soil moisture Divergence of Soil moisture expressed In terms of Darcy's law Due to soil matric potiential

Add vertical flux Due to hydrostatic forces

Sink of moisture Due to ET

#### Land Surface Parameterizations:

• First generation: 'Bucket' Models

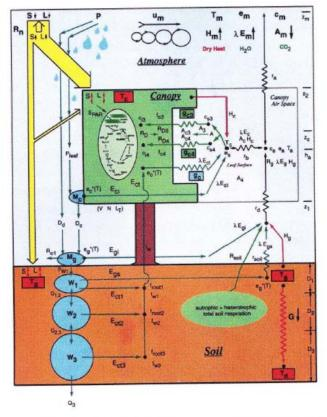


*Terrestrial Hydrometeorology*, First Edition. W. James Shuttleworth. © 2012 John Wiley & Sons, Ltd. Published 2012 by John Wiley & Sons, Ltd.

**Figure 24.1** Schematic diagram of the SVATS used in early studies of the effect of land surfaces on weather and climate based on the 'Budyko Bucket'.

#### Land Surface Parameterizations:

# Implementation of plant/canopy resistance formulations

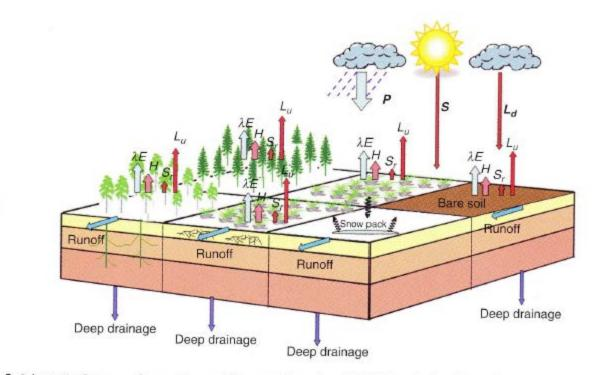


**Plate 2** A schematic diagram of the physical and physiological processes represented in the second generation Simple Biosphere (SiB2) soil vegetation atmosphere transfer scheme. (From Colello *et al.*, 1998, published with permission.)

- Akin to Ohm's law for electrical circuits
- Reduces flux based on a variety of factors:
  - Plant cover fraction
  - Quality and amount of solar radiation
  - Atmospheric vapor pressure deficit
  - Leaf temperature
  - Soil moisture status

Jarvis-Stewart Model:  $\frac{1}{r_s} = g_s = g_0 g_c g_R g_D g_T g_M$ 

2<sup>nd</sup> Generation land models: P-M-style canopy resistance formulations



**Plate 3** Schematic diagram of second generation one-dimensional SVATs in which a plot-scale micrometeorological model with an explicit vegetation canopy was applied at grid scale.

- 3<sup>rd</sup> Generation land models:
  - Better soil hydrology: Richard's Eq., improved 'runoff'

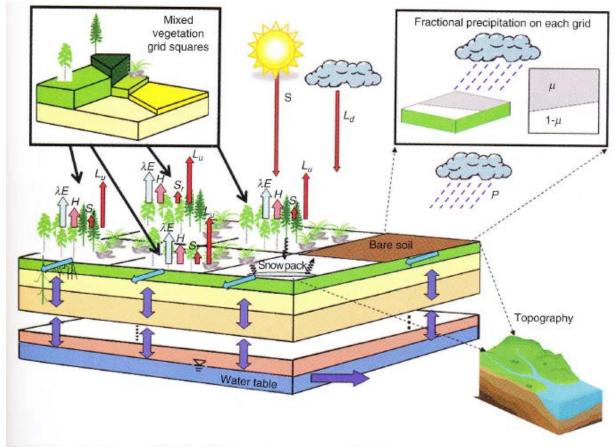
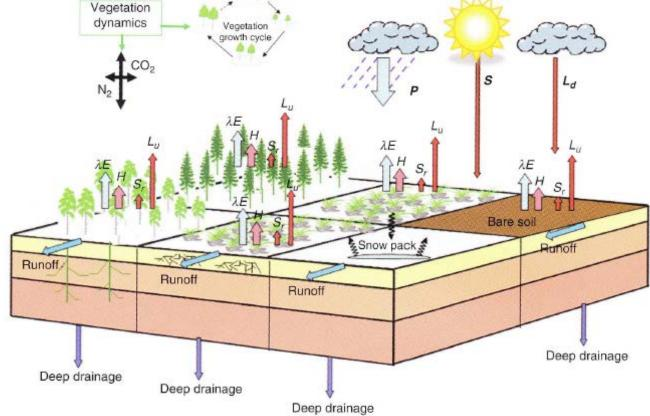


Plate 4 Schematic diagram of SVATS with improved representation of hydrologic processes.

 4<sup>th</sup> Generation land models: Photosynthesis and dynamic phenology



**Plate 5** Schematic diagram of SVATS with improved representation of vegetation related processes, including CO<sub>2</sub> exchange and ecosystem evolution.

- The 'greening' of land surface models:
  - Allowed for greater physiological control or specification of various plant resistance/conduction terms:
  - 'Photosynthesis-based' conductance formulation (Ball-Berry):

$$\frac{1}{r_s} = m(A_n/C_s)P_lF_e + \frac{1}{r_{s\,min}}$$

- An carbon assim. Cs – CO2 concentr. PI – atmosheric press. Fe – humidity stress fact.
- Plant physiology-based 'carbon-assimilation' capacity (Farquhar)

 5<sup>th</sup> Generation land models: Sub-grid variability, distributed hydrology, data assimilation

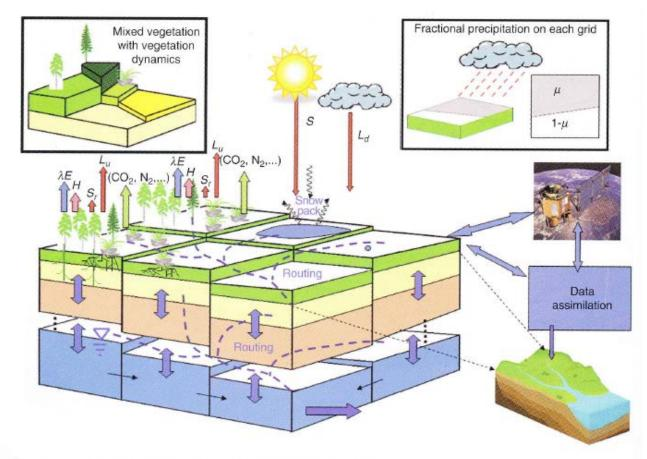
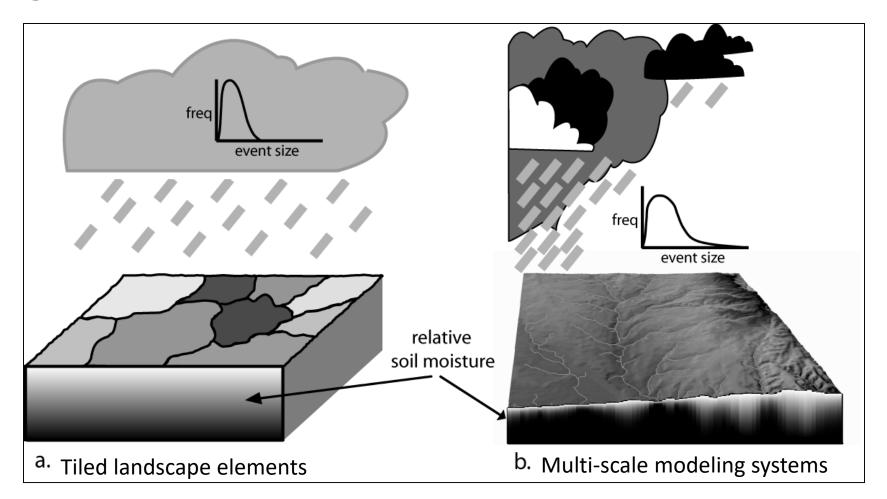


Plate 6 Schematic diagram of potential future developments in SVATS.

# Modern integrated land surface models:

• Linking multi-scale process models in a consistent Earth System Modeling framework



#### Land surface parameterizations:

**Table 24.1** Requirements in a Soil-Vegetation-Atmosphere Transfer (SVAT) scheme: (A) Basic variables that must be calculated at each model time step by a SVAT if it is used in a meteorological model; (B) Additional required calculations to allow representation of the hydrological impacts of climate; (C) Additional required calculations to allow representation of changes in CO<sub>2</sub> (and perhaps other trace gases) in the atmosphere.

#### A. Basic requirements in meteorological models

- Momentum absorbed from the atmosphere by the land surface requires the effective area-average aerodynamic roughness length.
- Proportion of incoming solar radiation captured by the land surface requires the effective area-average, wavelength average solar reflection coefficient or albedo.
- 3. Outgoing longwave radiation (calculated from area-average land surface temperature) requires the effective area-average, wavelength average emissivity of the land surface.
- 4. Effective area-average surface temperature of the soil-vegetation-atmosphere interface required to calculate longwave emission and perhaps energy storage terms.
- Area-average fraction of surface energy leaving as latent heat (with the remainder leaving as sensible heat)

   to calculate this other variables such as soil moisture and/or measures of vegetation status are often required, these either being
   prescribed or calculated as state variables in the model.
- 6. Area-average of energy entering or leaving storage in the soil-vegetation-atmosphere interface (required to calculate the instantaneous energy balance).

#### B. Required in hydro-meteorological models to better estimate area-average latent heat and to describe the hydrological impacts of weather and climate

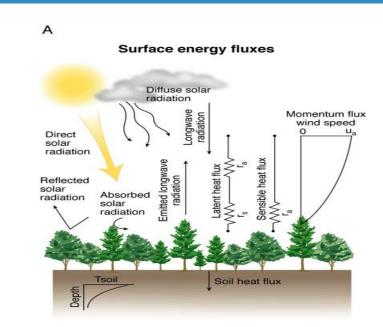
7. Area-average partitioning of surface water into evapotranspiration, soil moisture, surface runoff, interflow, and baseflow.

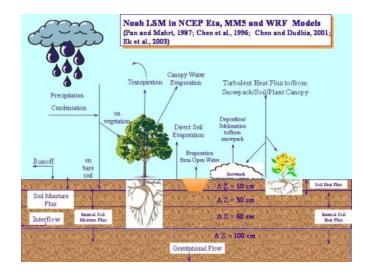
#### C. Required in meteorological models to describe indirect effect of land surfaces on climate through their contribution to changes in atmospheric composition

8. Area-average exchange of carbon dioxide (and possibly other trace gases).

# Community land surface models:

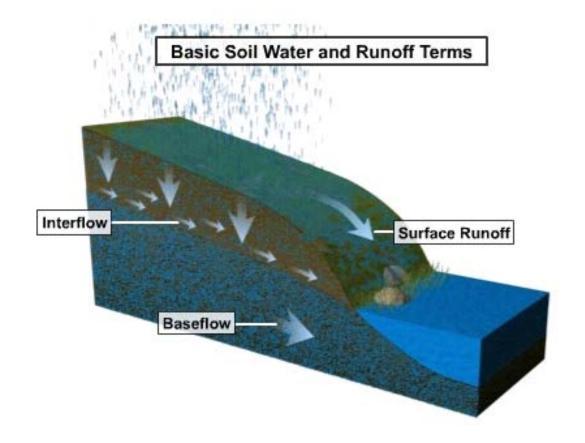
- 1. Community Land Model (CLM-deprecated):
  - a) Designed for climate/Earth system modeling
  - b) Emphasizes biogeochemical (C/N) and ecosystem complexity
  - c) Coupled to CCSM and regional climate models where *timescale of terrestrial dynamics is relevant for climate behavior*
- 2. Community 'Noah' and 'NoahMP' land surface model:
  - a) Designed for use in numerical weather prediction
  - b) Relatively simple, robust and efficient, emphasizing computational efficiency for operational forecasting
  - c) Coupled to NCEP NAM, GFS and NCAR WRF
- 3. Both models have an open and mature working group structure comprised of scientists from many disciplines (though clearly biased towards atmospheric sciences)





# 'Moving Water Around': scale and process issues

- Terrain features affecting moisture availability (scales ~1km)
  - Routing processes: the redistribution of terrestrial water across sloping terrain
    - Overland lateral flow (dominates in semi-arid climates)
    - Subsurface lateral flow (dominates in moist/temperate climates)
    - Shallow subsurface waters (in topographically convergent zones)
  - Channel processes
  - Built environment/infrastructure
  - Water management
  - Other land surface controls:
    - Terrain-controlled variations on insolation (slopeaspect-shading)
    - Soil-bedrock interactions



# Model Parallelization

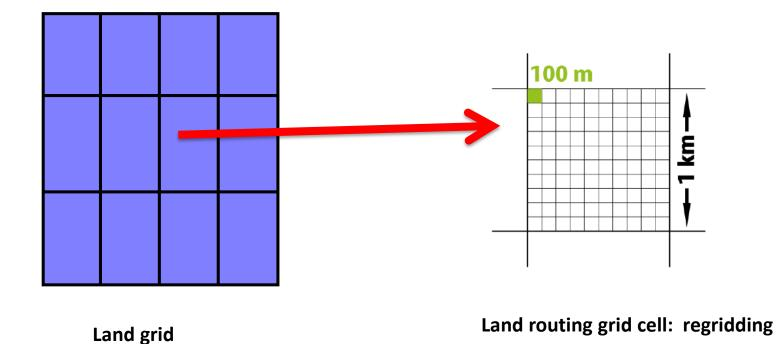


• Three Data Grids

Land Grids: (ix,jx), (ix,jx, n\_soil\_layer) Land Routing: (ixrt,jxrt), (ixrt,jxrt,n\_soil\_layer) Channel Routing: (n\_nodes), (n\_lakes)

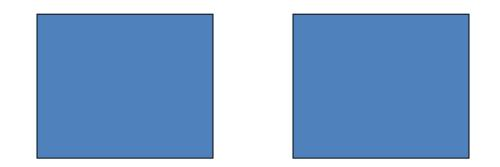
- Parallel Scheme
  - Two dimensional domain decomposition
  - Distributed system only

#### WRF-Hydro Multi-Grids Domain Decomposition:



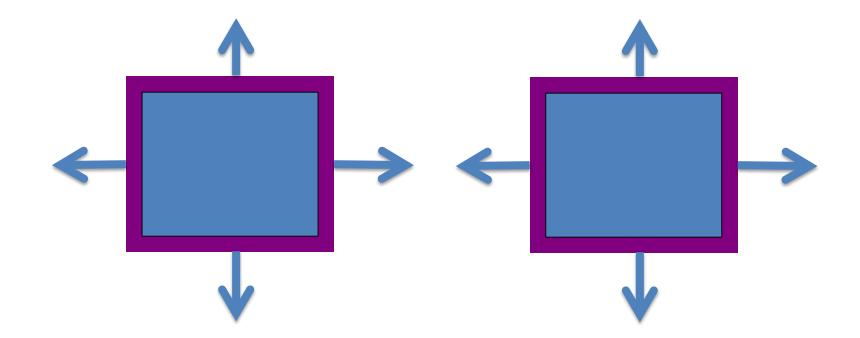
One CPU: Land grid, land routing grid cell, and channel routing nodes.

#### Distributed memory communications land grid:



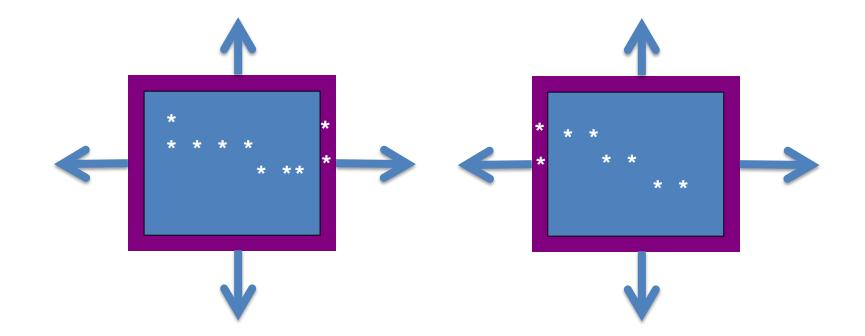
Stand alone columns require no memory communication between neighbor processors

# Distributed memory communications land routing grid:



Lateral routing DOES require memory communication between neighbor processors

# Distributed memory communications channel routing:



Lateral channel routing DOES require memory communication between neighbor processors, although the arrays are reduced to the sparse matrix of the channel elements

- Coupled with WRF
- 'Un-coupled' with HRLDAS (1-d Noah land model driver, Noah-MP)
- Coupled with LIS
- Coupled with CLM under CESM coupler (working on recent release of CLM in WRF)



WRF-Hydro: <a href="http://www.ral.ucar.edu/projects/wrf\_hydro/">http://www.ral.ucar.edu/projects/wrf\_hydro/</a>